

# Green Infrastructure Strategy 2021 Greener Places

Summary document



www.southglos.gov.uk/greenerplaces

#### Green Infrastructure Strategy 2021: Greener Places – Summary document

## Contents

Foreword		4
1	Introduction	5
	About our area	5
	Conservation sites and rivers	7
	Heritage, culture and tourism	7
	Trees and woodlands	8
	Public open spaces	9
	Public Rights of Way and highway verges	9
2	The benefits of green infrastructure	10
3	Our vision	11
4	Our council plan	12
5	The 'green thread'	13
6	Our outcomes	14
	Protected and restored nature	15
	Greater resilience to the changing climate	17
	Sustainable water management	19
	Improved health and wellbeing for all	21
	Sustainable places	23
	Valued healthy landscapes	25
	Sustainable local food production	27
	A green and resilient economy	29
	Stronger working together	31
7	Our green infrastructure network	33
	Potential strategic green and blue infrastructure corridors	34
8	Our green infrastructure programmes	35
	Current locality programmes	35
	Current network scale programmes	36
9	Our Green Spaces Management Plan	37
	Our green space groups	37
	How we manage our green spaces	38

#### Green Infrastructure Strategy 2021: Greener Places – Summary document

10	Action Plan	40
11	Maps	41
	South Gloucestershire maps	41
	South Gloucestershire – our area	41
	South Gloucestershire Nature Recovery Network	42
	Flood risk areas	43
	Air Quality Management Areas	44
	Key heritage and ecology designations	45
	Levels of deprivation	46
	Accessing services and facilities – main rail, bus and walking/cycling routes and networks	47
	Soil/agricultural land classification	48
	Landscape character assessment (2014)	49
	Potential strategic green and blue infrastructure corridors	50
	West of England green infrastructure areas	51
	West of England maps	52
	Accessibility to open space in the West of England	52
	West of EnglandNature Recovery Network	53
2	References	55

nature

people

places

### Foreword

s we respond to the challenges of the climate and nature emergency, the Covid-19 pandemic and inequality gap, how we plan, design, and manage all things green (our green infrastructure) is at the heart of our ambition and work for a greener, healthier and resilient future.

We all have a part to play in responding to these challenges. This needs important changes to all areas of our work and lives. From how we manage our green spaces, plan for new development to making our high streets greener.

Whilst the size of the challenge must not be underestimated, it is also important to acknowledge our partnerships and the work we have done so far together.

This strategy explains our priorities, what we want to achieve and the action we will take to green our places.

We want to work with everyone who lives in, works in, and visits South Gloucestershire to bring together and deliver a vision now and into the future for 'greener places where people and nature thrive'.

**Toby Savage** Leader of South Gloucestershire Council



#### **Green infrastructure (GI)**

is the term used to describe the natural environmental features of an area and the natural connections (or network) between these features.

Green infrastructure also includes 'blue infrastructure', which are areas of wetland, water bodies and water courses.



#### About our area

South Gloucestershire has a rich and varied landscape. Our area extends from the Severn Estuary across commons, ancient woodlands, rivers, and farmland, to the Cotswold scarp and the Bristol urban fringe.

In the heart of the <u>Western Gateway partnership area</u>, South Gloucestershire lies to the east and north of the City of Bristol and connects the West of England with the Midlands and Wales.

Our population is projected to rise to 354,000 by 2043, and this 25% increase is the sixth highest projected population growth in England.

South Gloucestershire includes three economic enterprise areas at Severnside, Filton and Emersons Green and the South Gloucestershire 'Tec Arc' which includes the Bristol and Bath Science Park.

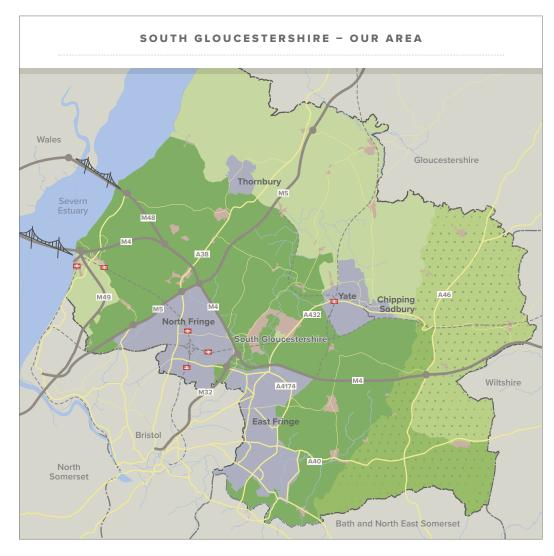
Over 40% of South Gloucestershire is a Green Belt which surrounds and separates Bristol and Bath.

Our location, environment, heritage, and access to the countryside are important reasons why South Gloucestershire is a great place to live, work and visit.



Highway verge

nature



#### Key

---- South Gloucestershire Boundary

	Green Belt
•••	Cotswolds Area of Outstanding Natural Beauty
	Urban areas and market towns

#### Rural settlements

_	Motorway
	A roads
	Railway

#### Heritage, culture and tourism

South Gloucestershire has many heritage, cultural and tourist destinations, including:

Dyrham Park 

- **Avon Valley Railway**
- Bristol Zoo's Wild Place
- The Wave

Grimsbury Community Farm

Cotswold Way - National Trail

These reflect our rich landscapes and heritage.

#### **Conservation sites and rivers**

South Gloucestershire has international, national, and local nature and geological conservation sites and areas.

This includes the:

- Severn Estuary Special Area of Conservation
- Cotswold National Landscape Partnership (Area of Outstanding Natural Beauty) There are also 22 nationally important Sites of Special Scientific Interest (SSSI).

The rivers Avon and Frome are vital wetland corridors and habitat for wildlife that support our ecological network.



The River Frome

#### **Trees and woodlands**

Tree canopy covers approximately 11% of South Gloucestershire. This includes Lower Woods SSSI which is one of the largest ancient woodlands in the South West.



'The Tortworth chestnut'. This majestic ancient tree is one of the oldest and most famous sweet chestnut trees in the country. At well over 600 years old, with legend dating the tree back to 800 AD, this chestnut and other ancient trees across South Gloucestershire provide inspiration for our work now to plant a legacy for future generations.



#### Public open spaces

Our parks and open spaces come in a range of shapes and sizes from urban parks, play areas, and allotments, to extensive woodlands, commons, and nature reserves.

These spaces provide vital green space for people and nature, right in the heart of our communities.

Improving how we manage and connect our public open spaces strengthens our green infrastructure network and makes our communities greener.



arure

laces

people

Page Park, Staple Hill

#### Public Rights of Way and highway verges

These are an important part of our green infrastructure that connect people and wildlife across our urban and rural areas.

We manage:

- 1,257km of <u>Public Rights of Way</u> which is the same distance as walking from Lands' End to John of Groats, depending on which route you take!
- 2.9 million m<sup>2</sup> of verges which is the same area as over 400 football pitches.

We are improving the way we manage our verges for more habitat for nature.

## 2 The benefits of green infrastructure

The natural environment provides the water, food, clean air, shelter and other resources upon which all life on earth depends. Even though many of us live in towns and cities, we are part of and depend on nature for these resources too.

When green infrastructure is well planned, designed, managed and connected it makes the most of these natural resources and services which are known as 'ecosystem services'.

#### This includes:

- natural flood management
- improved soil and water quality
- habitat for pollinating insects who we need to pollinate our crops and fruit trees
- locked in carbon that reduces greenhouse gases in the atmosphere
- cooling and shading to help us adapt and be resilient to climate change
- the resources we use for building and industry

#### Having high quality green infrastructure and greener places can give us:

- space for recreation to help our health and wellbeing
- space for nature to thrive
- space to grow our food
- green corridors and networks that people and wildlife can move through
- social spaces to meet outdoors
- more attractive and healthier places to live
- a more resilient economy by making our high streets and business areas somewhere people want to be



#### 'Greener places where people and nature thrive'



This strategy explains our vision and plan for green infrastructure to improve the environment and our area.

It includes how we will:

- create more habitat for nature
- have quality public open spaces
- manage green infrastructure to adapt to the changing climate and support health and well being
- have green infrastructure at the heart of new development planning
- work with our partners, communities, and residents to have more, improved and better connected green infrastructure

nature people laces



Our council plan sets out the priorities for our work across the council.

It recognises the need to work together in response to the challenges of the climate and nature emergency and to reduce the inequality gap.

'Action on the climate and our environment is a fundamental challenge which must inform and influence all our priorities and commitments.' South Gloucestershire Council Plan 2020 - 2024

nature

people

laces

CLOSING THE INEQUALITY GAP - ADDRESSING THE CLIMATE EMERGENCY - DELIVERING VALUE FOR MONEY



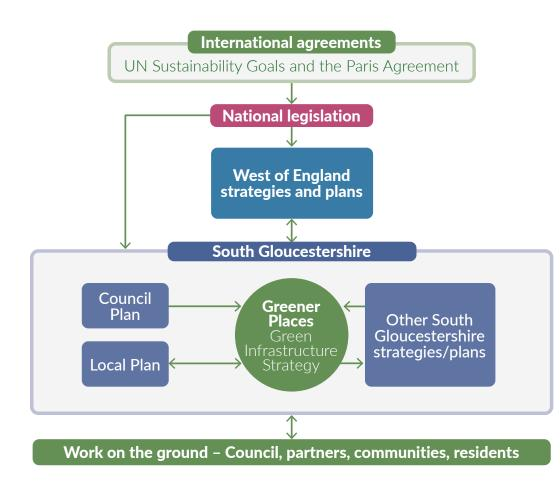
The 'green thread' shows how we link our work with regional, national, and global commitments for the environment.

nature

people

places

It highlights how we are connected to the environment, and the difference we can all make in our everyday lives.





Our outcomes and commitments have been shaped by what you have told us and contribute to the:

- West of England Joint Green Infrastructure Strategy 2020 (JGIS)
- Our Council Plan 2020 2024
- Climate Emergency Strategy

They also support the government's 25 Year Environment Plan.

Our overall commitment for green infrastructure:

We will lead, enable and inspire action to put nature, climate change and health at the centre of all our plans and work through improving our green infrastructure.







### Protected and restored nature

#### Our commitment

#### Protect, restore, connect and increase nature.

Creating 'bigger, better, more and connected' habitat for nature – our 'Nature Recovery Network', is central to our plans and work to respond to the Nature Emergency.

By improving the size, quality, and connectedness of habitat for nature, we can create stronger and bigger natural networks. This helps wildlife to move, thrive and be more resilient to climate change and other pressures, compared to when habitat is isolated and unconnected.

The <u>West of England Nature Partnership (WENP)</u> has mapped Nature Recovery Network gaps, opportunities and priorities for woodland, grassland and wetland habitat across the West of England.

Hedgerows, dry stone walls, our highway verge networks and residential gardens also play an important role in providing habitat and connecting larger areas of nature.

A stronger and healthier natural environment and green infrastructure network also supports the health and wellbeing of people.



Highway verge - Tytherington, South Gloucestershire

To do this we will:

- include nature and the environment in all our work, plans and decisions
- have a 'Local Nature Recovery Strategy' that delivers on the Environment Bill
- improve our woodlands, wetlands, and grasslands
- work with our <u>partners</u> to take action to improve the water quality and biodiversity of our rivers
- have a 'Pollinator Action Plan' to restore and improve pollinator networks
- double our tree cover and contribute to The Forest of Avon Plan
- reduce pollution and litter (Resources and Waste Strategy 2020 and Beyond)
- improve water and soil quality
- reduce our use of pesticides
- increase populations of insects and other wildlife

Our work with residents, partners and other landowners will lead, enable, and inspire action to protect and restore nature across our area and give many benefits for people too.

#### Why this matters

16

Globally we are facing a dramatic decline in nature because the environment is under growing pressure from many causes, such as development, agriculture and the changing climate.

The nature crisis also directly effects people. For example, 75% of our food production depends on insect pollination.

The <u>Global Assessment Report on Biodiversity and Ecosystem Services 2019</u> (IPBES) says:

**60%** of the worlds wild animals have been lost since 1970

The UK Stage of Nature Report 2019 tells us that we have:

**46%** fewer butterflies in the UK

## **95%** fewer hedgehogs, swifts and swallows across the West of England

Locally 20% of our trees are ash trees which are at high risk from ash dieback. This is having a major impact on our ash trees, woodlands and tree canopy cover across South Gloucestershire and the UK.

We need to act now to ensure we have a healthy, natural environment, now and for future generations where people and nature can thrive.



#### Our commitment

We will respond to the Climate Emergency by strengthening our green infrastructure to support adaptation and resilience to the changing climate.

By improving the size, quality, and connectedness of habitat for nature, we can create stronger and bigger natural networks. This helps wildlife to move, thrive and be more resilient to climate change and other pressures, compared to when habitat is isolated and unconnected.

#### To do this we will:

- have a clear plan for our green infrastructure and nature recovery priorities to support adaptation and resilience to the changing climate.
- deliver our commitments for green infrastructure and nature recovery in our yearly Climate Emergency Action Plan

people

- manage land we are responsible for so that it is resilient to the changing climate
- set up new ways to bring in more funding for our climate and nature emergency work
- work with our partners to have improved green infrastructure which supports communities to adapt and be resilient to the changing climate
- work with our partners to have better and greener local walking and wheeling routes as set out in the <u>South Gloucestershire Cycle Strategy</u>, <u>Joint</u> <u>Local Walking and Cycling Infrastructure Plan</u> and <u>Joint Local Transport Plan 4</u>

Green infrastructure plays a vital role in capturing carbon from the atmosphere, through the natural life processes of trees, vegetation, algae, and plankton. This is called carbon sequestration.

When we lose our green and blue infrastructure carbon is released back into the atmosphere which is a big cause of climate change.

We must help protect captured carbon that is stored in plant materials, soils, sediment, rocks and 'fossil fuels'.

We can do to this by protecting, restoring and creating natural habitats.

#### We will aim to:

- protect locked in carbon in our soil, trees, and wetlands
- plant more trees to give cooling and shading
- use new and existing green infrastructure to provide natural resilience to flood and drought
- have well-connected, nature rich land and local public open spaces
- improve our walking and wheeling routes to encourage car free travel

This holistic approach will help us be resilient to the changing climate and have zero carbon communities where nature can flourish.

#### Why this matters

Average UK temperatures have increased by nearly 1°C since the 1980s. This impacts nature and people, including increased flooding, heat and drought.

The Intergovernmental Panel on Climate Change reports that:

**30%** of species may be at risk of extinction if the climate warms by an average of 1.5°C.

We know that climate change impacts on those already experiencing inequality more.

Globally, we need to act to help achieve the United Nations 2030 Agenda for Sustainable Development central commitment to 'leave no one behind'.



Tree planting at Warmley Forest Park during Tree Week 2019



### Sustainable water management

#### Our commitment

We will take action to respond to and manage flood and drought risk, improve water quality, restore our rivers, and connect wetland habitat.

To do this we will:

- work with our partners in the Bristol Avon Catchment Partnership
- connect and restore wetland habitat in our Nature Recovery Network, including across the Severn Vale
- deliver the River Frome Catchment Plan
- provide guidance to manage flood and drought risk through our Supplementary Planning Documents for new development
- protect our communities and enhance nature by delivering the Avonmouth and Severnside Enterprise Area (ASEA) Ecological Mitigation and Flood Defence Project

#### Why this matters

The rivers Avon and Frome give vital wetland habitat and networks for wildlife.

The Severn Estuary and foreshore is an internationally protected Ramsar area due to its global significance for wildlife including migrant birds.

We also have many ponds, lakes, streams, drainage ditches and watercourses across our area.

Locally and globally our river catchments, lakes, ponds, coastal areas, and wetlands are under growing pressures. This comes from pollution, development, agriculture, unsustainable fishing, and climate change.

The World's Forgotten Fishes Report, World Wildlife Fund, 2021 says:

**33%** of freshwater fish are threatened with extinction.

The government wants all waterways in England to meet good ecological status by 2027.

The Bristol and Avon catchment has only:

#### **11%** of waterways classed as having good ecological status.

This shows how much work there is to be done to restore our rivers across the UK.

We are already seeing flooding and rising sea levels because of climate change.

Our Local Flood Risk Management Plan says what we are doing to manage flood risk.

This includes using green infrastructure to give natural and sustainable flood management in existing communities, new developments and roads.

Well designed and managed green and blue infrastructure helps us to:

- respond to and manage flood and drought risks
- create resilient communities
- improve water quality
- have connected wetlands that help nature



View of the Severn Estuary from Littleton Warth, South Gloucestershire



## Improved health and wellbeing for all

#### **Our commitment**

We will improve health and wellbeing and reduce inequalities by creating and maintaining greener places which boost the health and wellbeing of everyone.

To do this we will:

 work with our equality and diversity groups to deliver and review progress on our Equalities Action Plan and <u>Council Equality Plan</u> larure

people

- deliver green infrastructure commitments in the Joint Health and Wellbeing Strategy
- plant more trees and have better walking and wheeling routes to reduce exposure to air pollution and increase active travel
- increase 'green social prescribing' as set out in the West of England Nature Partnership <u>Mainstreaming Green Care Plan</u>
- help children and young people use green spaces through the <u>Children</u>, young people and families partnership and <u>Early Help Strategy 2019-2024</u>

#### Why this matters

A healthy environment is essential for our health and wellbeing. Good green infrastructure is central to improving the quality of our air, water, soil, and biodiversity.

#### Greener places help us:

- relax
- connect with nature
- meet other people
- play sport
- go walking or running
- grow food in our communities

Research from the University of Exeter shows that:

**2** hours a week in nature improves health and wellbeing.

Being able to enjoy nature has been even more important during the Covid-19 pandemic. Making our places greener is at the heart of our recovery and regeneration work.

We want everyone to be able to access and enjoy local, high quality green spaces in our communities. This will help improve health and wellbeing and reduce inequalities.

nature

people

laces





#### Our commitment

We will maximise the multiple benefits of green infrastructure in both new and existing communities to create nature rich, resilient places where people and nature thrive.

#### To do this we will:

- manage the green spaces and networks that the council is responsible for to create sustainable places
- use our core strategy to make new communities sustainable
- refer to our supplementary planning documents when planning new developments
- make sure our core strategy is up to date with latest national requirements and best practice
- include green infrastructure and biodiversity at the start of design for all new projects
- take the lead in increasing biodiversity when planning infrastructure and transport projects
- plan and design new development in line with national requirements and Local Plan 2020 priorities and principles

#### Why this matters

Meeting the needs of our growing population across the West of England is both a challenge and an opportunity.

We must balance the need for new housing and infrastructure with the pressures on our natural environment.

The United Nations Department of Social and Economic Development says that: **68%** of people across the world will be living in built-up areas by 2050

In South Gloucestershire our population is made up of:

- 63% of people living in suburban areas (on the outskirts of town)
- 17% of people living in market towns
- 20% of people living in villages and rural areas

Improving our green infrastructure is important to help communities adapt and be resilient to the changing climate.

We must make sure that the environment and how it supports us is thought about when we start planning for new communities.

Creating nature rich sustainable green places will benefit everyone.

We encourage standards like <u>Building with Nature accreditation</u> and <u>BREEAM</u> Certification to be used at the start and heart of design.

We have clear guidance on 'what good looks like' and standards that need to be met as part of the planning process in our Supplementary Planning Documents.

This helps us to have high quality sustainable development.



Lyde Green, South Gloucestershire



#### **Our commitment**

We will create and manage green infrastructure to conserve and enhance our landscapes, heritage, sense of place and culture.

To do this we will:

- work with our neighbouring authorities to improve and maintain green infrastructure across our region
- update our planning policy to improve how we care for and celebrate our historic, archaeological, natural, and cultural heritage (including our landscapes and conservation sites)
- restore and improve Hawkesbury and Inglestone Common with <u>Countryside</u> Stewardship funding
- enhance and restore our valued landscapes through our <u>green infrastructure</u> programmes including River Frome Reconnected and Common Connections
- protect and maintain our Heritage Routes, National Trails, and Public Rights of Way
- work with our partners in the Cotswolds National Landscape Partnership

#### Why this matters

Our landscape character, views, and historic, archaeological, and natural heritage are an important part of our places and who we are.

We also have a legal duty to protect and manage our environment and heritage.

Our landscapes and heritage are increasingly at risk from climate change, nature loss, land use pressures and rising maintenance costs.

As we explain in our Local Plan 2020, good planning, design, and management of our green infrastructure helps us 'to protect and enhance the character, distinctiveness, quality and intrinsic features of the local landscape'.



We also want to encourage everyone to get involved and feel connected with our natural and built heritage. To access, enjoy and celebrate what matters to us, to improve wellbeing and bring communities together.



nature

people

laces

View from the Cotswold Way National Trail



#### **Our commitment**

We will protect the best agricultural land and enhance our pollinator network and increase opportunities for local food production and food markets.

To do this we will:

- take into account the need to protect the best soils and agricultural land when planning new development
- improve habitat for bees and insects through a Pollinator Action Plan
- have a grazing policy for council owned land that helps food production, biodiversity, and carbon sequestration
- update our allotment regulations to make sure they help climate and nature emergency action
- have a hedgerow management policy for the hedges we manage (which we will share with other landowners)
- work with local farmers and landowners to get investment to manage land sustainably through Environmental Land Management Schemes (ELMS)
- work with local food producers, businesses, our partners, and residents to support local food production and markets
- restore our orchards and plant more fruit trees and new community orchards on council owned land

#### Why this matters

Agricultural land use covers approximately half of our area and includes land managed for pasture, crops, and mixed farming.

We also have allotments, orchards and community food growing networks including the South West Food Hub.

Soil health is vital. A single hectare of soil can store and filter enough water for 1000 people. But soil can take hundreds of years to form.

Since 1945 (after World War 2) policy, machinery, and intensive food production has caused overgrazing, pesticide use and removal of hedgerows.



arure

27

Because of this our soils, environment and landscapes are not as good or as productive as they were.

Globally around:

**75%** of crops grown need to be pollinated by insects

But insect numbers are plummeting, causing the Nature Emergency and increasing pressure on our food production and economy.

Sustainable local food production helps to:

• reduce our carbon footprint, improve soil health and water quality

nature

laces

people

- restore hedgerows, woodlands, and species rich meadows
- increase pollinator habitat and networks
- improve carbon storage
- improve our health and economy
- bring communities together through local food growing and markets



Conservation grazing at Parkway North Park and Ride car park with our partners <u>Street Goat</u> to help manage the site for the small blue butterfly



### A green and resilient economy

#### **Our commitment**

We will optimise the role and contribution of green infrastructure to support a green and resilient economy.

To do this we will:

- work with our partners to make our high streets and communities greener
- work with our partners to make the most of our green infrastructure for local recreation and tourism
- look after the green places and networks we manage
- get external funding to restore Kingswood Park as part of the regeneration of Kingswood
- work with our partners to develop opportunities for green skills training, work experience, and apprenticeships in green space management (including training for volunteers)
- have a tree nursery and contract growing to meet our tree planting goals
- get funding for our green infrastructure priorities for people and nature
- have opportunities for investment in biodiversity on our land

#### Why this matters

High quality green infrastructure helps to create greener, better connected and thriving places which are more attractive to customers and businesses.

Greener places improve our quality of life, support health and wellbeing and reduce pressures and costs on health and social care.

The Public Health England – <u>Improving access to green space 2020 review</u> says that £2.1 billion per year could be saved in health costs if everyone in England had greenspace to do physical activity.

The Environment Agency estimates that woodland in the West of England is worth:

**£717m** in carbon capture, air quality improvements and hazard regulation.

This figure is highlighted in The Forest of Avon Plan.

Delivering value for money is an overarching theme of our <u>Council Plan</u> and is a primary role of the council.

The <u>HM Treasury Dasgupta Review 2021 – The Economics of Biodiversity</u> highlights the urgent need to consider nature in all we do.

It gives a road map for a green economy and a sustainable future including to:

nature

people

laces

- only use resources and make demands on nature that we can replace and increase
- change how we measure the success of society to guide us on a more sustainable path

It also says that our financial, educational, and wider systems need to be changed now and continued into the future .

We need to value nature across all areas of our lives and when we make decisions.



Kingswood Park



## Stronger working together

#### **Our commitment**

We will work with everyone to deliver our commitments to achieve shared goals for green infrastructure.

#### Residents

#### Including the South Gloucestershire Equalities Forum

#### **Regional partners**

- West of England Joint Green Infrastructure Strategy 2020
- West of England Nature Partnership (WENP)
- The Forest of Avon Plan
- Bristol Avon Catchment Partnership
- <u>Cotswold National Landscape Partnership (AONB)</u>

#### Town and parish councils

Including work together to prepare and deliver <u>Local Nature Action Plans</u> to help restore nature.

#### Community groups and volunteers

Including our <u>Community Spaces Network</u> and <u>Climate Emergency Community</u> Engagement Group and <u>CVS South Gloucestershire</u>.

#### Businesses and employers

Including the Local Strategic Partnership.

Local farmers and landowners

Including Environmental Land Management Schemes.

#### Why this matters

We want everyone to feel included and inspired to get involved and to know that their contribution is recognised and valued.

We all have a part to play in our goals for the environment.

Working together is how we will achieve our vision for 'greener places where people and nature thrive.'



Members of our Community Spaces Network (2019) with Neptune (The 'Warmley Giant') at Warmley Heritage Gardens. This Grade 2 listed statue, is claimed to be the largest garden statue in Britain and the oldest concrete statue (erected by William Campion c. 1750)



Identifying and mapping our main green infrastructure network and features is at the heart of work to achieve our priorities for the environment, and to help us plan new housing and development through our Local Plan.

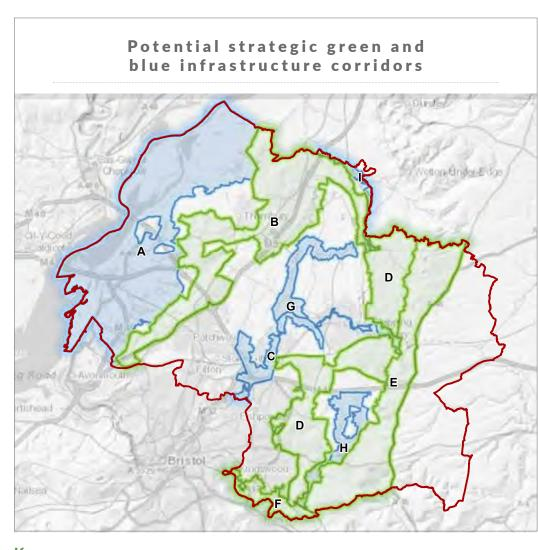
To do this we also work with our partners across the region because our green infrastructure links to the wider network. This is especially important for our work to respond to the Climate and Nature Emergency

Our Local Plan will set out a new green infrastructure policy for South Gloucestershire which will be guided by the Environment Bill and new planning legislation as explained in our <u>Green Infrastructure Supplementary Planning</u> Document 2021.

To update our evidence, we are investigating nine potential green infrastructure corridors for South Gloucestershire across our network. This will help us protect and enhance existing assets and connect and extend our green infrastructure and Nature Recovery Network.

It is important to highlight that these are potential corridors which are being investigated. These corridors also have a different purpose to green belt land and are not additional green belt.

people



#### Key

- South Gloucestershire Boundary
- Blue Infrastructure Corridor
- A: Shepperdine-Oldbury on Severn- Severn Beach (Severn Estuary and Levels)
- B: Charfield-Alveston-Hallen (Western Scarp/Severn Ridges)
- C: Winterbourne-Kendleshire- Hambrook (River Frome Corridor)
- D: Wickwar-Westerleigh-Bitton (Westerleigh Vale/ Oldland Ridge/East Fringe)
- E: Hawkesbury-Old Sodbury-Upton Cheyney (Cotswold Scarp)

- Green Infrastructure Corridor
- F: Hanham Green-Hanham Abbots- Bitton (Avon Valley)
- G: Wickwar-Iron Acton-Yate (Ladden Valley)
- H: Hinton-Doynton-Bitton (Boyd Valley)
- I: Huntingford-Charfield-Wickwar (Little Avon River Corridor)

Names in brackets cross reference to descriptions within the Greener Places: Green Infrastructure Strategy 2021, which highlight the key geomorphological features that the corridors are associated with.



## 8 Our green infrastructure programmes

To achieve our green infrastructure outcomes, we are working with our partners to prepare, fund and deliver our priority programmes.

This includes 2 broad categories:

- 1. Locality programmes in a particular location or area, such as the River Frome Reconnected and Kingswood Park restoration programmes.
- 2. Network scale programmes for a specific type of green infrastructure or habitat type, such as our programmes to change highway verge management and doubling of tree canopy cover.

For each programme, more detailed projects are being prepared to deliver green infrastructure investment within an area, or across the network.

All programmes are at different stages, and more programmes will be added in the future in response to new priorities and opportunities.

#### **Current locality programmes**

 Common Connections – Bristol Eastern fringe
 To restore and connect habitat including linking registered common land, unimproved grasslands, woodlands and associated habitats along the South

Gloucestershire/East Bristol urban fringe.
 River Frome Reconnected - River Frome catchment
 To restore and improve the health and resilience of the Bristol Frome river
 and its catchment, and make sure the river can be accessed and enjoyed by
 all.

people

 Avonmouth and Severnside Enterprise area (ASEA) Flood Resilience and Ecological Mitigation project - Severnside To improve flood defence, wetland habitat and public access across the Severnside area.

- String of Pearls Severn vale and estuary To connect and restore wetland habitat of the protected Ramsar area of the low lying vales and coast of the Severn Estuary to support resilience to the changing climate in this area and improve biodiversity and public access.
- WaterSpace River Avon catchment
   To improve the green spaces and rights of way along the River Avon between Bath and Bristol.

#### Lower Woods Link – Lower Woods to the Cotswolds

To create additional buffer habitats around Lower Woods and improve woodland links to Cotswold woodlands. Lower Woods is the most extensive area of ancient woodland in the West of England.

#### • Kingswood Park – Kingswood

To restore and enhance the heritage, landscape and facilities of Kingswood Park to create an accessible green space which is resilient to the changing climate and where people can come together. The project will also link to the Kingswood Town Centre regeneration programme, making Kingswood a better place to live, work and visit.

#### Grimsbury Community Farm centre for nature restoration and climate change adaption - Kingswood

A council owned and managed community farm, providing a key public open space resource and facilities for play and recreation, reducing health inequalities, farming education, skills and training and a showcase for sustainable land management.

#### Hawkesbury and Inglestone Common – Hawkesbury and Inglestone Assley, Hareley, Inglestone and Hawkesbury Commons are managed under a Higher Tier Countryside Stewardship scheme which enables the council to work with the local community to manage these commons for the benefit of all who use them. They will be enhanced for nature through tree planting, scrub management, grassland and pond enhancements.

#### • Yate spur shared use path - Yate

To connect Yate with the Bristol and Bath Railway Path, by providing a continuous off carriageway 'green corridor' for commuting, leisure and recreation.

#### Current network scale programmes

## Tree planting – doubling of tree canopy cover To plant and establish trees across South Gloucestershire by 2030, to double tree canopy cover at maturity.

Nature Recovery Network
 To achieve a bigger, better, more and connected ecological network across
 our area.

#### Highway verges for nature Change how we manage highway verges and council owned green spaces to provide more habitat for nature.

- **Retrofit for nature** Make space for nature within existing buildings and the road network.
- Greener communities
   Greening our priority neighbourhood communities to reduce inequalities and improve the environment for people, place and nature.

# Our Green Spaces Management Plan

The council is responsible for over 11,000 areas of green space, 1,257 km of Public Rights of Way and 2.9 million  $m^2$  of verges. We work with our partners, and residents to care for these spaces and networks.

Our parks and open spaces come in a range of shapes and sizes from urban parks, play areas, and allotments, to extensive woodlands, commons, and nature reserves. They provide vital green space in our communities for people and nature.

The Public Rights of Way (PROW) network connects our green spaces and communities, providing important 'highways for people and nature' across our green infrastructure network and area.

Managing and maintaining these green spaces and networks is essential to meet legal requirements and achieve healthy and sustainable communities for people, places, and nature.

We need to manage our green spaces, so they are attractive, safe and welcoming for everyone. This includes improving accessibility, reducing litter and providing rich habitat for nature.

# Our green space groups

Our green space groups bring together sites which have similar purposes and management requirements to support our work to care for and improve them.

Our green space groups				
Formal Parks	Small amenity green space	Outdoor sports facilities		
Historic Parks and Gardens	Trees and woodlands	Allotments		
Community farm	Community orchards	Cemeteries (operating)		
Neighbourhood recreation parks	Hedgerows	Closed churchyards and other burial grounds		
Local community open spaces	Green corridors	War memorials		
Countryside parks	Green roundabouts	Picnic sites		
Local Nature Reserves	Blue infrastructure	Car parks		
Commons	Play and activity areas	Civic spaces and high streets		

Built facilities in our green spaces provide a wide range of important functions. This includes community centres, pavilions, cafes and toilets which improve accessibility, support a wide range of activities and add high social, environmental and economic value.

## How we manage our green spaces

We use an asset management approach to review and manage our green spaces. This helps us to focus resources where it is needed most, to plan our budgets and apply for other funding.

The benefits, contribution, and value of our green spaces for people, places and nature has been highlighted in recent years. In particular, the Covid-19 pandemic has led to increased use of green spaces and shone a light on their role and value.

Valuing the full 'natural capital' benefits of green spaces highlights the return on investment of funding and the need for maintenance and improvement.



The cost to the Council of managing our green spaces is around **£12** per resident per year

people

Volunteers contribute many hours of vital work each year to help us manage and care for our green spaces and nature, with a value of well over £125,000 of volunteer hours per year.

Our <u>Community Spaces Network</u> includes voluntary groups and individuals who work with us and our partners to care for local green spaces. This includes Friends groups, Public Rights of Way volunteers, local nature groups, wildlife special interest groups and 'In Bloom' groups.

People from all walks of life find volunteering to care for green spaces and nature in their community enjoyable and rewarding. Volunteering offers many benefits including the chance to meet new people, learn new skills and boost health and wellbeing. For more information about helping look after your local environment or to find a local community group visit <u>Friends and conservation groups</u> or sign up for our Community Spaces newsletter.

- Over £2.7million of external funding secured between 2016 and 2021 to improve our green spaces.
- The cost to the council of managing our green spaces is around £12 for each resident every year.
- Our public open spaces also play an important role in providing a venue for a wide range of local businesses and community events which bring social, health, economic and cultural benefits. This includes community events, educational visits, Forest Schools, personal trainers and film locations.
- Information about hiring public open space is available at <u>Hire of Public Open</u> <u>Space</u>
- We will continue to update our green spaces webpages to improve and provide more information about how we manage our green spaces.

Find out more: Green Infrastructure Strategy - Greener Places full document



View from the Cotswold Way across South Gloucestershire



Read our Action Plan to find out how we will put this strategy into action and how you can get involved.

We will review, report on progress and update our Action Plan each year. We will refresh this strategy in line with Council Plan priorities and changes in legislation.

Find out more at South Gloucestershire Council Green Infrastructure Strategy



'The truth is the natural world is changing. And we are totally dependent on that world. It provides our food, water and air.

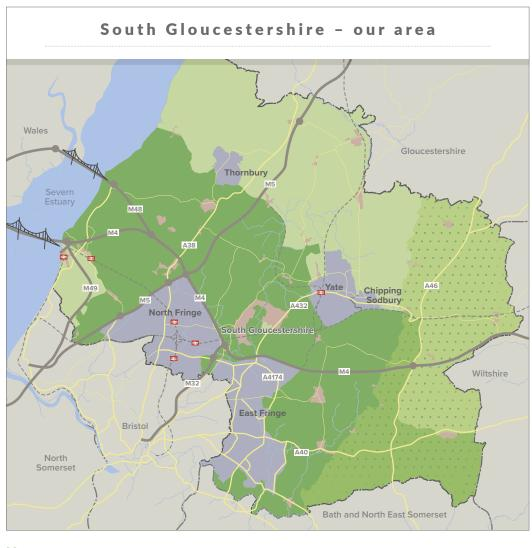
'It is the most precious thing we have, and we need to defend it.'

Sir David Attenborough, BBC 2020

40



# South Gloucestershire maps

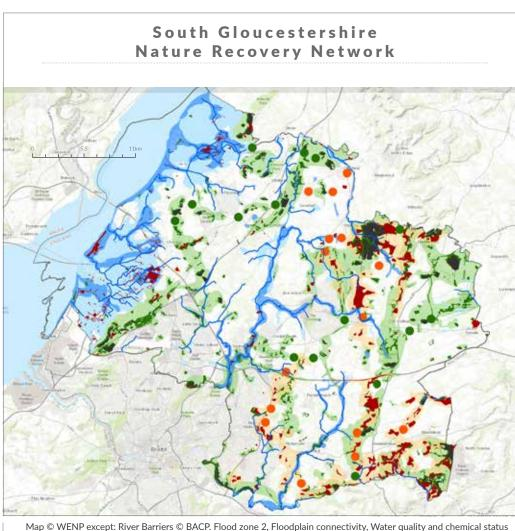


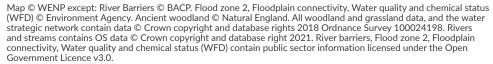
#### Key

South Gloucestershire Boundary		
	Green Belt	
••	Cotswolds Area of Outstanding Natural Beauty	
	Urban areas and market towns	

	Rural settlements	
_	Motorway	
	A roads	
	Railway	







Water

# Key



Grassland connectivity opportunities

Grassland strategic network

#### Woodland

Existing woodland

- Woodland connectivity opportunities
- Woodland strategic network

# South Gloucestershire NRN for woodland, grassland and wetland habitat including gaps in the network (indicated by dots) which are priorities to improve connectivity and join up the network. www.wenp.org.uk/nature-recovery-network

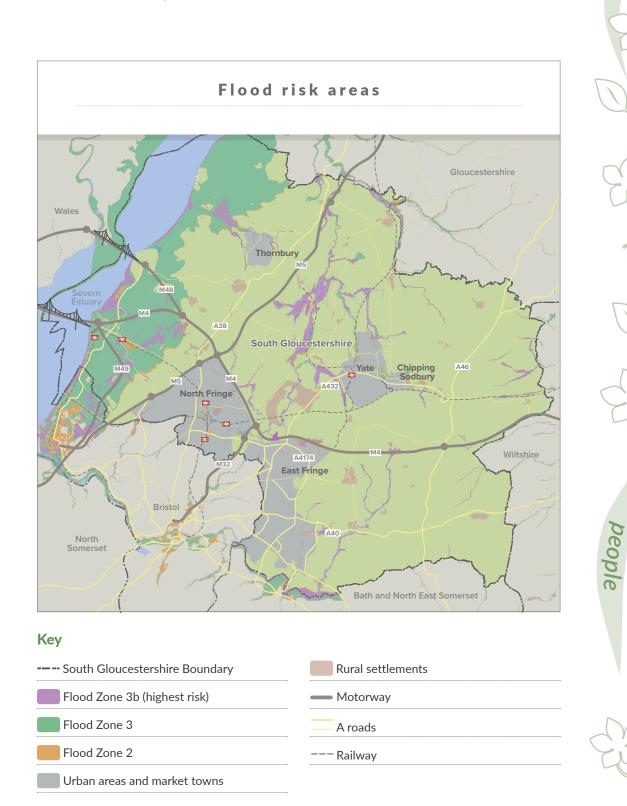
Wetland strategic network
 Rivers and streams

nature

people

laces

Indicative wetland opportunities



nature

places



Since December 1997 each local authority in the UK has been carrying out a review and assessment of air quality in their area. This involves measuring air pollution and trying to predict how it will change in the next few years. The aim of the review is to make sure that the national air quality objectives will be achieved throughout the UK by the relevant deadlines. These objectives have been put in place to protect people's health and the environment.

If a local authority finds any places where the objectives are not likely to be achieved, it must declare an Air Quality Management Area there. This area could be just one or two streets, or it could be much bigger.

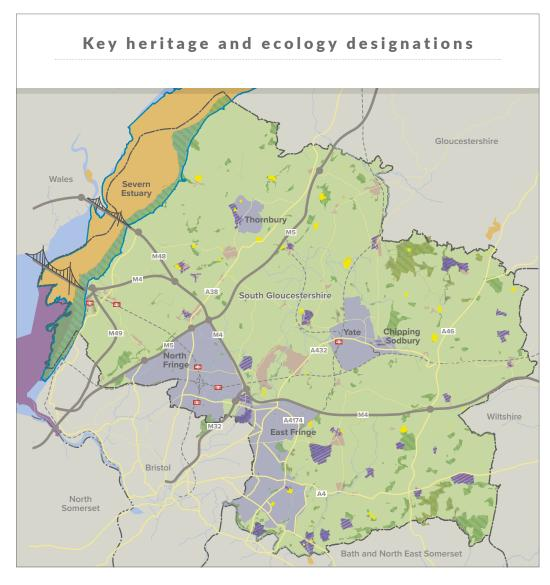
Then the local authority will put together a plan to improve the air quality – a Local Air Quality Action Plan.

Defra UK Air: January 2020 uk-air.defra.gov.uk/aqma




Currently (2021) there are 2 Air Quality Management Areas in South Gloucestershire: Staple Hill and Kingswood – Warmley.

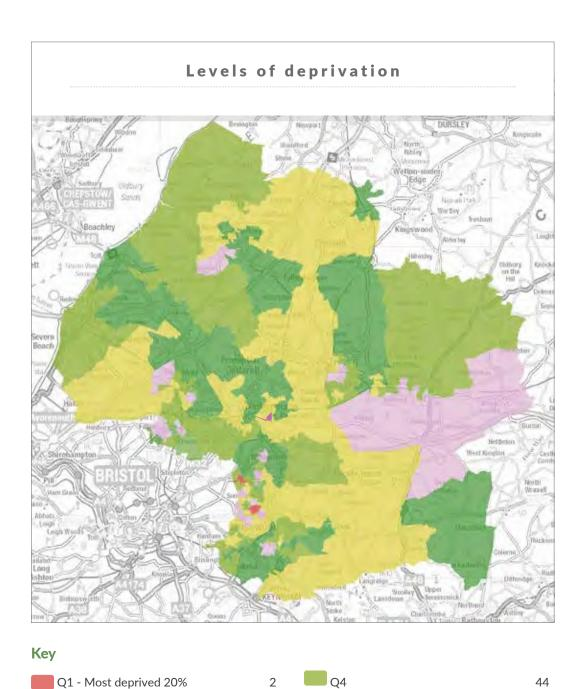




#### Key







19

30

Q5 - Least deprived 20%

nature

people

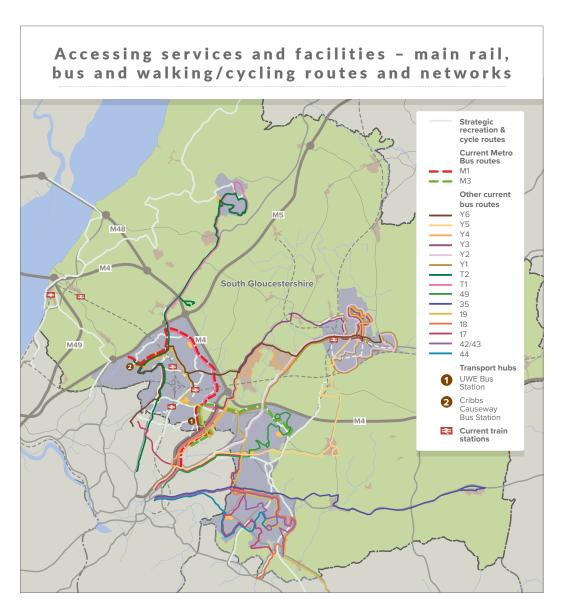
places

44

70

Q2

Q3

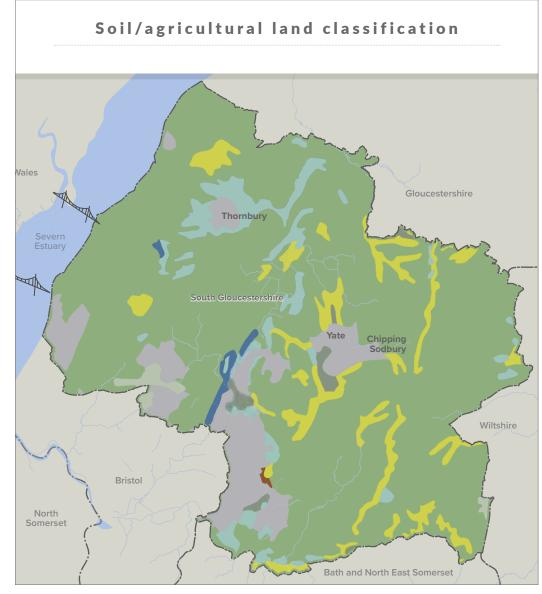


#### Key

South Gloucestershire Boundary		- Motorway
	Town centres	A roads
	Urban areas and market towns	Pailway
		Kanway
	Rural settlements	
	-	



www.southglos.gov.uk/greenerplaces

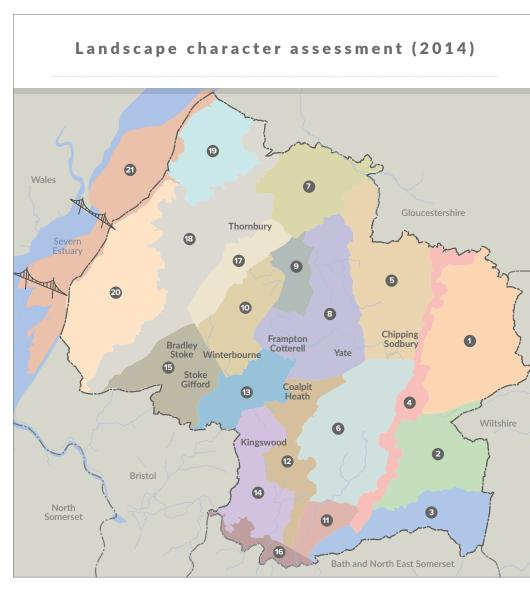


Imagery copyright Getmapping PLC 2021, © Crown copyright and database right 2021. OS 100023410.

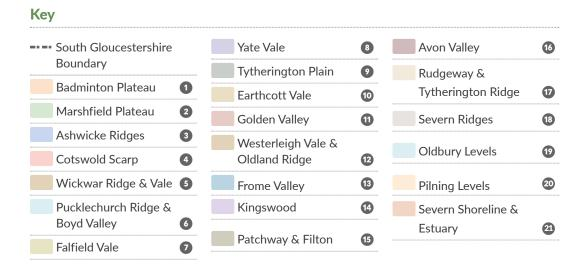
#### Key

Agricultural land classification:	Grade 5
Grade 1	Grade 6
Grade 2	Grade 7
Grade 3	South Gloucestershire Boundary
Grade 4	






Source Information based on British Geological Mapping This map is reproduced from Ordnance Survey material with the permission of Ordnance Survey on behalf of the Controller of Her Majesty's Stationery Office Crown copyright. Unauthorised reproduction infringes Crown copyright and may lead to prosecution or civil proceedings. South Gloucestershire Council Licence No 100023410, 2013.







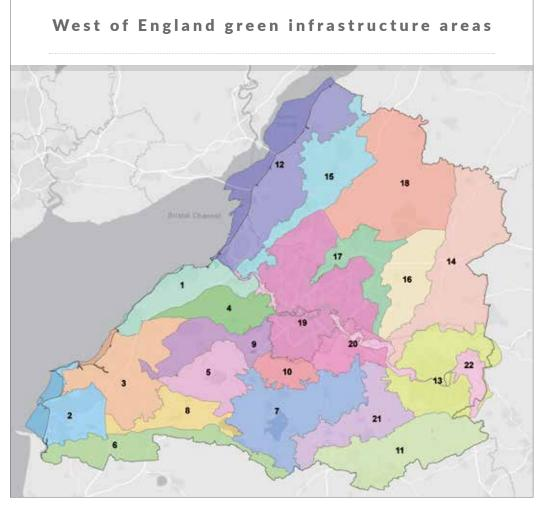
### Key

- South Gloucestershire Boundary
- Blue Infrastructure Corridor
- A: Shepperdine-Oldbury on Severn- Severn Beach (Severn Estuary and Levels)
- B: Charfield-Alveston-Hallen (Western Scarp/Severn Ridges)
- C: Winterbourne-Kendleshire- Hambrook (River Frome Corridor)
- D: Wickwar-Westerleigh-Bitton (Westerleigh Vale/ Oldland Ridge/East Fringe)
- E: Hawkesbury-Old Sodbury-Upton Cheyney (Cotswold Scarp)

- Green Infrastructure Corridor
- F: Hanham Green-Hanham Abbots- Bitton (Avon Valley)
- G: Wickwar-Iron Acton-Yate (Ladden Valley)
- H: Hinton-Doynton-Bitton (Boyd Valley)
- I: Huntingford-Charfield-Wickwar (Little Avon River Corridor)

Names in brackets cross reference to descriptions within the Greener Places: Green Infrastructure Strategy 2021, which highlight the key geomorphological features that the corridors are associated with.





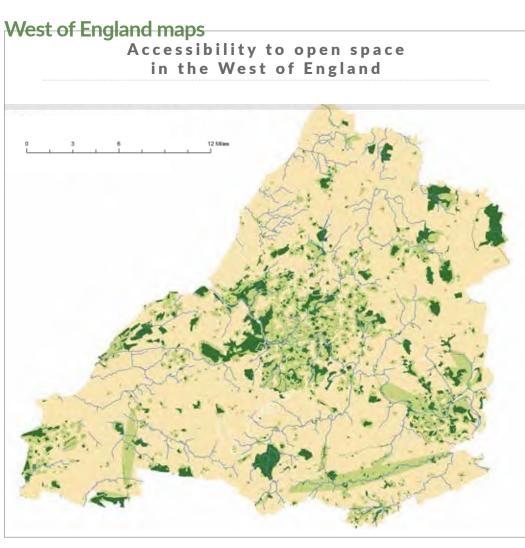
Source: South Gloucestershire Local Plan Core Strategy 2006-2027 Policy CS2: Green Infrastructure

#### Key - Areas in South Gloucestershire highlighted

- 1 Clevedon Portishead and Gordano
- 2 Weston-super-Mare and Environs
- 3 North Somerset shoreline and Moors
- 4 Wooded uplands, Abbots Leigh, Tickenham, Failand
- 5 North Somerset Open Plateau and wooded slopes
- 6 Mendip Slopes and outliers
- 7 Chew Valley
- 8 Yeo Valley and Spring line villages

- 9 Nailsea, Backwell, Long Ashton and Environs
- 10 Dundry Hill
- 11 Cam, Wellow and Somer Valley around Norton Radstock
- 12 Severn Estuary Shoreline and levels
- 13 Bath and Environs Bathscape
- 14 Cotswold Scarp and Dip Slope
- 15 Ridges, Shirehampton to Tytherington

- 16 Pucklechurch Ridge, Boyd and Golden Valleys
- 17 Frome Valley Westerleigh Vale – Oldland Ridge
- 18 The South Gloucestershire Vales
- **19 Greater Bristol**
- 20 Keynsham and Environs
- 21 Undulating plateau Newton St Loe to Hinton Blewett
- 22 River Avon Valley



© WENP 2018. Data sources used with permission include: Avon Wildlife Trust, Woodland trust, national Trust, Natural England, OS Green Space

#### Key

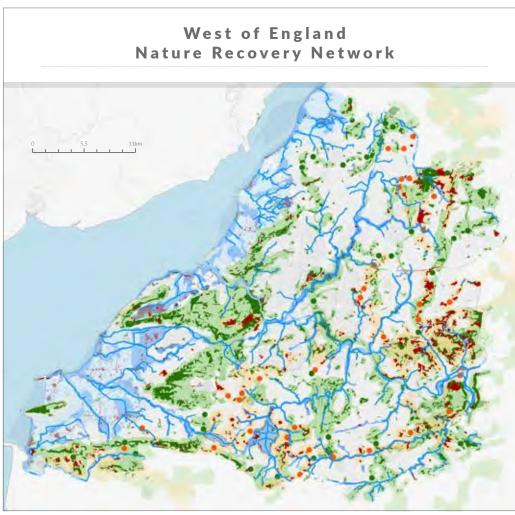
Open green space

Deficient in access to open green space

Acessible to open green space

(within 300m walk)

- Rivers



53

Map © WENP except: River Barriers © BACP. Flood zone 2, Floodplain connectivity, Water quality and chemical status (WFD) © Environment Agency. Ancient woodland © Natural England. All woodland and grassland data, and the water strategic network contain data © Crown copyright and database rights 2018 Ordnance Survey 100024198. Rivers and streams contains OS data © Crown copyright and database right 2021. River barriers, Flood zone 2, Floodplain connectivity, Water quality and chemical status (WFD) contain public sector information licensed under the Open Government Licence v3.0.

#### Key

#### Grassland



- Existing grassland
- Grassland connectivity opportunities

Grassland strategic network

#### Woodland

Existing woodland



Woodland strategic network

#### Water

- Wetland strategic network
- Rivers and streams
  - Indicative wetland opportunities



Green Infrastructure Strategy 2021: Greener Places – Summary document



www.southglos.gov.uk/greenerplaces



A list of legislation, policies, plans and evidence included in this Green Infrastructure Strategy summary. More references are available in the full strategy document at South Gloucestershire Green Infrastructure Strategy 2021 full document.

#### International

Global Assessment Report on Biodiversity and Ecosystem Services (IPBES)

Paris Agreement

UN 2030 Agenda for Sustainable Development

**UN Sustainable Development Goals** 

National UK legislation

Agriculture Act 2020

DEFRA 25 year Environment Plan 2018

Environmental Bill 2021

**Environmental Protection Act 1990** 

Equality Act 2010

Wildlife and Countryside Act 1981

National Planning Policy Framework NPPF

Natural Environment and Rural Communities Act 2006 (NERC)

Town and Country Planning Act 1990

UK Biodiversity Action Plan BAP



#### Regional

Bristol Avon Catchment Partnership

**Cotswolds Conservation Board** 

Healthier Together Sustainability & Transformation Partnership

Joint Green Infrastructure Strategy 2020

Joint Local Transport Plan 4

Joint Public Rights of Way Plan 2012-2016

Local Walking and Cycling Infrastructure Plan

West of England Nature Partnership (WENP) Nature Recovery Network mapping and methodology 2019

South Gloucestershire

Adult Mental Health and Emotional Wellbeing Strategy 2017-2021

Biodiversity Action Plan 2016-2026

Climate Change Strategy 2018-2023

Core Strategy 2006-2027

Cycle Strategy

Council Plan 2020-2024

Early Help Strategy 2019-2024

Equalities Plan 2016-2020

Highways Asset Management Framework

Joint Health & Wellbeing Strategy (JHWS) 2017-2021

Landscape Character Assessment (2014)

Local Flood Risk Management Strategy (LFRMS) (2015-2020)

Local Food Plan 2018-2021



www.southglos.gov.uk/greenerplaces

Green Infrastructure Strategy 2021: Greener Places - Summary document

Supplementary Planning Documents 2021

Sustainable Community Strategy 2016-2036

Tree Asset Management Plan 2018

**Research and evidence** 

'A dose of nature' University of Exeter 2019

HM Treasury Dasgupta Review 2021

Intergovernmental Panel on Climate Change

Public Health England - Improving access to greenspace - a new review for 2020

nature

laces

people

Town and Country Planning Association TCPA green infrastructure research database

The World's Forgotten Fishes, WWF (worldwildlife.org) 2021

UK State of Nature Report 2019 - National Biodiversity Network NBN

2811 • GI Summary • 10/21

www.southglos.gov.uk/greenerplaces